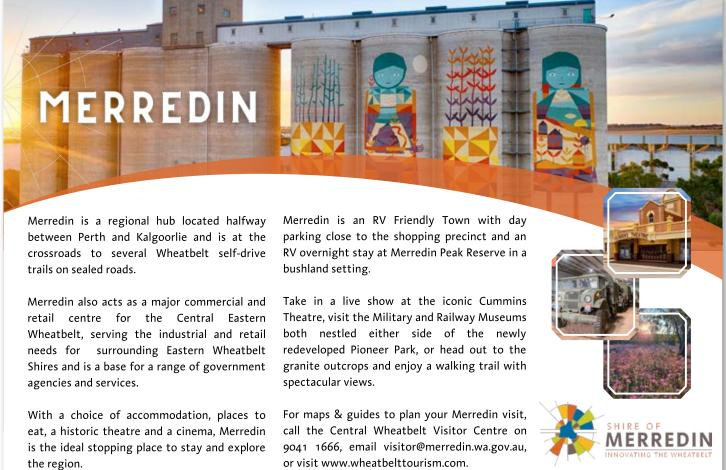


www.wheatbelttourism.com

Beacon | Bencubbin | Bruce Rock | Corrigin | Cunderdin | Dowerin | Hyden | Kellerberrin Kondinin | Koorda | Kulin | Lake Grace | Merredin | Meckering | Mukinbudin | Narembeen Nungarin | Quairading | Southern Cross | Tammin | Trayning | Westonia | Wyalkatchem





HIGHLIGHTS...

- Climb ancient granite rocks for scenic vistas of woodlands & vast horizons
- Experience the everchanging colours of our expansive salt-lakes
- Camp out under the stars & experience our night skies in all their glory
- Reconnect with history through the many museums, collections & historical sites

Be entertained at a historic theatre,

- Follow seasonal wildflower drives or walking trails through town reserves
- a retro drive-in or cinema

 Get a taste of homemade delights
 at cafes, restaurants & country pubs
- Join the ambience of agricultural shows, colourful markets & annual events
- Be amazed at the outdoor public art installations on buildings & wheatbelt silos
- Book yourself in for a cultural tour, wildlife night tour or seasonal wildflower tour

Welcome to Country

FOLLOW THE FOOTSTEPS OF OUR ANCESTORS

A "Welcome to Country" is the unwritten rule that Aboriginal people are still using and have done so for thousands of years. This acknowledgement pays respect to the Traditional Owners, ancestors and the continued cultural, spiritual and customary practices and rights of Aboriginal people. It also provides an increase in awareness and recognition of Australia's Aboriginal peoples and cultures.

The Wheatbelt region is home to three distinct Aboriginal groups: The Njaki Njaki Nyoongar, the Ballardong Nyoongar and the Gubrun, each with traditional Aboriginal cultural governance landscapes that continue to this day. These places have been as much a part of the landscape, entwined with the different geographic areas with ecological distinctions that shape the identity of Aboriginal groups to the spectacular places and scenery.

As a visitor, we ask that you pay respect to the land and the places you choose to visit. We wish you a safe journey as you travel through our lands. Please remember that each step you take today, is in the footprints of our Ancestors.

ANNUAL EVENTS CELEBRATE OUR CULTURE!

Meet the locals and experience country hospitality throughout the year at monthly markets, agricultural shows and field days, theatre productions, live music concerts, drive-in movies, motor sports, bush races and wildflower tours. Australia Day, ANZAC Day and Remembrance Day are celebrated in most regional communities.

www.wheatbelttourism.com/events

FEBRUARY

- Kellerberrin Woodstock Country Muster
- Koorda Drive-In (monthly Feb-Dec)

MARCH

- Mt Marshall & District Show
- Nungarin Vintage Rally & Searchlight Party
- Nungarin Wheatbelt Markets (monthly Mar-Dec)

APRIL

Merredin Show

AUGUST

- Dowerin GWN 7 Field Days
- Wyalkatchem Rodeo
- Yilgarn Agricultural Show

SEPTEMBER

- · Corrigin Agricultural Show
- Koorda Show

- Merredin Country Music & Dance Weekend
- · Newdegate Field Days
- Quairading Agricultural Show
- · Southern Cross Car & Bike Show
- · Tammin Fuse Festival
- Trayning Tractor Pull, Burnouts and Mud Bog
- Wave Rock Weekender
- Wildflower Season (seasonal tours)

OCTOBER

- Cunderdin Hot Rod & Classic Car Show
- Kulin Bush Races
- Mangowine Concert & Nungarin Harvest Festival Markets

NOVEMBER

 Bruce Rock Back to the Bush Veterans Reunion

i





85 Barrack Street, Merredin WA | (08) 9041 1666
visitor@merredin.wa.gov.au | www.wheatbelttourism.com
facebook.com/CWVCMerredin | @@centralwheatbeltvisitorcentre

<u>Njaki Njaki Aboriginal C</u>ultural Tours







Why not bring your friends or join a group for our weekend Tag-Along Tours. Join a small group of private vehicles travelling the Wheatbelt back roads in convoy led by Tour guide Mick and family.

There are several routes that we travel to some of the areas most picturesque places that we visit and camp at. Beautiful granite outcrops, natural salt lakes and various water holes that hold many cultural stories that link the landscape from thousands of years ago to the present.

No previous off-road experience needed, just imagination and adventure. No Camper Trailer, no worries, you can hire one of ours.

Duration: 2-3 days

Distance: Merredin-Tour-Merredin 200km-400km Road Conditions: Sealed and Un-Sealed

T: 0407 984 470

E: enquiries@njakinjaki.com.au W: www.njakinjaki.com.au

MjakiNjakiACT



Njaki Njaki Noongar Cultural Tours: Sharing Culture Exploring Country



LONGEST FRESH WATER PIPELINE

Interested in engineering? Keen to see wildflowers?
Plan a journey through the wide-open spaces of the Central and Eastern Wheatbelt as you follow the path of CY O'Connor's water pipeline scheme constructed over 100 years ago.

Duration: 2 to 4 days

Distance: 560km One Way Perth to Kalgoorlie Road Conditions: Great Eastern Highway with sealed roads or short stretches of maintained unsealed sections from the highway to the interpretation sites along the way.

Visit the original pump station sites and highlights like the Cunderdin No. 3 Pump Station Museum, the 1968 earthquake interpretive walk trail and memorial sites in Meckering, historical landmarks like the WWII army hospital site at Merredin Peak and relics of the gold rush era at the ghost towns near Southern Cross. Marvel at the size of the wheat silos and large rail yards, which attest to the significance of the surrounding agricultural land.

Visit Charles Gardner Nature Reserve, south of Tammin on route to see Tammin's Hunt's Well. Back in town visit Tammin's Hydrology Model, which demonstrates how salinity is impacting on the Wheatbelt landscape. Don't miss the view from the Kellerberrin Hill lookout as the pipeline takes you past rock water catchments and springtime wildflowers. See a rock wave formation and Charles Hunt's pioneer well at Totadgin Rock and Conservation Park 14kms south of Merredin.

At Merredin Peak, explore the bush walk or rock walk trail to an 1890's rock wall rainwater catchment around the top of the granite outcrop leading to a rock channel and spillway into Railway Dam. Cross the original site of the No. 1 Rabbit Proof Fence at Burracoppin 20km east of Merredin and head north from Carrabin to Westonia where history is preserved in the towns' buildings facades.

Westonia's gold mining and social history is encapsulated in the remarkable Hood-Penn Museum with a mine blast simulation tunnel. A pedestrian access ramp gives you a great view of the Edna May open cut mine 1km north of the town. At Southern Cross take in the Yilgarn History Museum displays and impressive mineral collection.

Travel 50km east to Karalee Rock and reservoir, a remarkable early example of a timber and steel aqueduct water catchment feature with RV camping beneath the eucalypt canopy. Natural history abounds as you continue on through the Great Western Woodlands, stopping at RV campsites in Boorabbin National Park and Boondi Rock and continuing onto Coolgardie and Kalgoorlie.



KELLERBERRIN

MECKERING TAMMIN

FOR YOUR FREE MAP & GUIDE CALL 1300 736 283 (WA ONLY)
OR (08) 9041 1666

COOLGARDIE_

SOUTHERN CROSS

For further information on your journey along the Golden Pipeline visit: www.goldenpipeline.com.au or www.weroc.com.au


Accommodation Options

There are numerous caravan parks and a number of Wheatbelt RV Friendly Towns and RV camp sites, some with toilets and/or RV dump points. If you are looking for a room, there are B & B's, self-contained units, farm stays, motels and hotels.

www.wheatbelttourism.com/accommodation







Duration: 4-5 Days
Distance: 847km
Road Conditions: Sealed

Your Wheatbelt experience begins when you leave Perth on the Brookton Highway, travelling 225km to Corrigin, where you can visit the iconic Dog Cemetery, enjoy the beauty of wildflowers in spring and wander through the Pioneer Museum.

Continue 49km onto Kondinin, taking in the beautiful fauna and flora along the way. Stop and stroll through the community garden and view the creative artworks. Walk the Yeerakine Rock trail to the unique ANZAC light horseman statue, before travelling 27km south towards Kulin, home of the famous Tin Horse Highway, a fun and entertaining drive showcasing imaginative community creations. The Kulin Visitor Discovery Zone gives visitors a sense of the region's history and identity.

Travel 73km south west to view the mighty salt lake at Lake Grace with its changing colours and take in the atmosphere of an early 20th century hospital, when you visit the only remaining Australian Inland Mission Hospital in the state. A friendly welcome awaits you at the Lake Grace

Visitor Centre. Extend your journey and visit Newdegate, along the FORM Public Silo Trail.

Continue northwards to the town of Hyden, with excellent overnight accommodation, dining and bright starry nights. Spend the following day exploring the internationally famous Wave Rock and surrounding attractions, before continuing 93km on the Mt Walker Road, with its colourful wildflowers, towards Narembeen.

Learn all about farming at the modern, interpretive Grain Discovery Centre, giving an insight into past and present in this typical Wheatbelt town.

Travel 39km to Bruce Rock, with its Amphitheatre and Sculpture Park, memorials to servicemen and fabulous aquatic centre for summer fun. Continue 48km to Kokerbin Rock, a massive monolith with incredible views and a great nature spot. Drive 39km to Quairading, check out 'El Toro', a life-size spanish bull sculpture in the centre of town and explore the amazing nature reserve and Nookaminnie Rock, great for wildflower spotting and watching the Wheatbelt's breathtaking sunsets. Take a leisurely trip back to Perth via the historic town of York.

FREE VISITOR GUIDE & MAP!

ROE TOURISM

For a memorable visit, pick up a copy of the 'Pathways to Wave Rock'
Map and Visitor Guide to take along on your journey. Available from Visitor

Centres or online at

www.pathwaystowaverock.com.au or email roetourism@outlook.com pathwaystowaverock.com.au





Tag your photos #pathwaystowaverock



Narembeen History Centre and Museum





Yeerakine Rock, Shire of Kondinin



Distance: 292km One Way Perth via

Toodyay to Merredin

Road Conditions: Sealed road with some unsealed access sections into nature reserves.

Discover the people who have helped make the Wheatbelt the place it is today. Learn the stories of the men from bushrangers to farmers and pastoralists and how the company that is Australia's largest exporter of grain was started right here in the Wheatbelt of Western Australia. Hear the accounts of the women who were lawyers, nurses, teachers, wives and mothers who conquered, survived and thrived in the harsh conditions of these towns that remain today. Come, take the time, learn the stories and explore the Pioneers' Pathway.

Leave the hustle and bustle of the city behind and follow Pioneers' Pathway Self Drive through the hills to the pretty farming town of Toodyay. Valley views and a patchwork of farmland make this a scenic stop for lunch at a local pub or

Goomalling, crossing the Avon River tributary at Mortlock River - a well-known wildflower stop during spring.

Step back in time at the heritage listed Slaters Homestead 2.5km east of Goomalling. Visit one of the earliest bulk handling wheat bins now housing the Wyalkatchem CBH Museum with heritage machinery and rare tractor displays. Camp at the National Trust's Mangowine Homestead 14kms north of Nungarin. An impressive 1897 steam locomotive, rolling stock and railway history is on display at the Merredin Railway Museum or take in a live show at historic Cummins Theatre.

World War II history comes alive at the Nungarin Heritage Machinery and Army Museum, the Merredin Military Museum and the 2/1st Army General Field Hospital site at Merredin Peak Reserve. Walk the many nature reserves protecting large areas of natural bushland and granite outcrops where

magnificent eucalypt trees dominate the landscape and seasonal wildflowers carpet the forest floor. Meet Rusty the Tin Dog and explore the Tin Dog Creek Walk Trail at Dowerin or other town reserves such as Korrelocking at Wyalkatchem, Eaglestone Rock and Talgomine Reserve at Nungarin and Tamma Parkland and Totadgin Conservation Park near Merredin.

website www.pioneerpathway.com.au

Looking for Accommodation?

the Pioneers' Pathway

There are numerous options for RV's with most towns having caravan parks and RV friendly camp sites, some with facilities and dump points. If you are looking for a bed, there are B & B's, self-contained units, farm stays, motels & hotels.









The Wheatbelt Way self-drive trail will lead visitors on an adventurous interpretive journey to the regional communities of Dowerin, Wyalkatchem, Koorda, Bencubbin, Beacon, Westonia, Mukinbudin, Nungarin and Trayning. Experience their natural attractions, history and heritage while offering unique opportunities to stay and experience friendly communities and open landscapes.

S

For history audios go to the Story Town Podcasts https://storytowns.com.au/

Duration: 3 - 5 days or more **Distance:** Approximately 900km - 1,000km **Road Conditions:** Sealed with stretches of good unsealed road to rock and bushland features.

This journey offers a memorable contrast of open farmlands, large rocky outcrops, with a profusion of bird and animal life. Marvel at the fascinating ways water was collected in the area, from the natural and Aboriginal gnamma holes, the pastoralists and prospectors wells to the water harvested from granite rocks in more recent times.

Depending on seasonal conditions there are carpets of small pink and yellow everlastings and numerous flowering shrubs, hakea, grevillea, wattle and eremophila, senna, dampiera and verticordia. Native orchids can be found, in early spring at the damp base of the granite outcrops while later in the season red bottlebrush and kunzea grow between the cracks.

Bird lovers will also find numerous birds wherever there is water collected on the granite rocks. Some of the rocks are massive with waves, caves and a tunnel. Views from the top are always breathtaking.

A variety of museums include, army, hospital, early farm machinery, the first CBH bulk handling wheatbin and a pioneer town house.

Memorabilia abounds, artworks, murals, sculptures, art deco buildings and a historical retro drive-in cinema, its one big collection of curiosities. Look to the dark night skies for a boundless canopy of jewelled stars.

Wondering where to stay?

There are excellent caravan parks available in most towns with cabin accommodation or camp under the stars at free camping sites with toilets, BBQs and picnic tables. For more personalised service try a country pub or any of the B & B's

FREE APP & HARDCOPY MAP!

Download the Wheatbelt Way App from your App Store now! Features:

NORTHAM

TOODYAY

PERTH

- Offline Map: No internet connection required
- Real-time GPS: track your location on a map at all times
- Trail notes that describe the road journey between each site
- Features stories that are relevant to each site and town.
- Services: Find meal, accommodation, campsites, RV dump points, fuel or visitor centres nearby you
- Audio files that complement the information at the stopping points along the trail.

For more information visit the Wheatbelt Way website www.wheatbeltway.com.au or call Central Wheatbelt Visitor Centre 1300 736 283.







Springtime Wildflowers, unique in the world



PUBLIC SILO TRAIL

Discover WA's largest outdoor art gallery celebrating the states regions in Northam, Merredin, Newdegate, Pingrup, Ravensthorpe, Albany and Katanning - Make this your next road trip!

Duration & Distance: Variable dependant on direction of travel and number of sites visited.

Road Conditions: Major highways and sealed roads,

some art sites with viewing laybys and interpretive signage.

Over three years the PUBLIC Silo Trail, by cultural organisation FORM, has created expansive world class murals on CBH Group grain silos in seven regional towns. Completed in 2018, this permanent, openair 'gallery' links rural and coastal towns across Western Australia's southern regions, spreading a visible legacy across silos, walls and electrical boxes from Northam to Albany.

Visit www.publicsilotrail.com

THE GRANITE WAY

A short self-drive trail encompassing some stunning granite outcrops, the largest being Kokerbin Rock and impressive views to Mt Stirling and Mt Caroline.

Duration: A few hours to take in the sights or stay overnight at Kwolyin Campsite

Distance: 60km

Road Conditions: Sealed and maintained unsealed roads.

A journey to some of the most amazing and iconic granite rocks in

the Wheatbelt, spectacular reserves and farming vistas. Interpretation at various sites, giving trail goers a greater sense of the rich flora and fauna, layered histories, fascinating geology and Aboriginal cultural history.

A partnership between the Shires of Bruce Rock, Quairading and Kellerberrin with a purpose-built free camping facility on the old Kwolyin townsite. The Kwolyin campsite boasts toilets, camp kitchen, picnic shelters, BBQ, fire pits, walking trails to Coarin Rock and a pioneer walk through the old town site.

THE GRANITE AND WOODLANDS DISCOVERY TRAIL

Hyden to Norseman - Explore one of the world's greatest untouched temperate woodlands.

Duration: 2 days+ **Distance:** Hyden to Norseman

302km

Road Conditions: Unsealed maintained road will be subject to closure after rain.

With quality interpretation there are 16 designated places to stop and immerse yourself in natural and cultural history, some sites with walk trails, picnic facilities and/or camping areas. This trail offers an alternative route to or from Kalgoorlie or Esperance to Perth or Eastern States. Be travel prepared, as there are no food, fuel or services along this trail.

Before you leave, check road conditions with the Shire of Kondinin T: (08) 9889 1006 or the Shire of Dundas T: (08) 9039 1205 and www.emergency.wa.gov.au

JOHN HOLLAND WAY & THE HOLLAND TRACK

Follow an early route blazed by John Holland cutting a cart track between Broomehill via Hyden to Coolgardie for use by horse and camel teams to transport supplies to the goldfields.

Duration: 3 days+

Distance: Broomehill to Coolgardie

600km

Road Conditions: Sealed and unsealed roads, sections 4WD only 2WD: The John Holland Way is suitable for conventional 2WD travel and connects the regional towns

between Broomehill and Coolgardie linking the farming region of WA's South West corner to the mining riches of the Coolgardie Goldfields traversing natural bush landscapes.

4WD: The Holland Track is for well-prepared 4WD travellers ONLY.

The track connecting towns of Hyden and the historic mining town of Coolgardie is 350km and not maintained or serviced and at times impassable. This route slices through bushland, past the Rabbit Proof Fence and stunning rock formations.

Before you leave check road conditions: Shire of Kondinin T: (08) 9889 1006 or Coolgardie Visitor Centre T: (08) 9026 6090.



PAGE 7 | SELF DRIVE TRAILS



NATURES DRAINAGE SYSTEMS

The waterways and wetlands of the Wheatbelt have been shaped over millions of years by the climate and geology. The Wheatbelt landscape of today is very flat and the ancient river valleys (paleochannels) have become filled with sediment. When significant rain falls, the salt lakes become fully functional aquatic systems with aquatic flora and fauna usually lying dormant as buried seeds and eggs awaiting the right conditions which attract bird life.

Salt lakes are fragile natural environments and are particularly susceptible to the physical impacts from off-road vehicles, motorcycles and quad bikes. These vehicles should NOT be driven on, or near the lake edge.



Even in their dry state, salt lakes offer stunning landscapes with great photo opportunities.

SALT LAKES IN THE CENTRAL WHEATBELT

Lake Baandee 排 本来

A popular ski lake 25km east of Kellerberrin off Great Eastern Highway. The Inland Water Ski Club have created recreation facilities, with swimming and skiing only possible after a significant rain event.

Lake Koorkoordine


Located 6km north of Southern Cross on the Bullfinch Road, this lake is named after the Aboriginal words for meat (Koorkoor) and place of (dine). Due to the water and wind erosion over the years some very interesting miniature caves, cliffs and bays await your discovery.

Statues Lake

Located 10km west of Kondinin on the Corrigin-Kondinin Road. View the eclectic statues created by a local Kondinin farmer Kelly Browning, from star pickets depicting various farming themes – 'waiting for hay', 'clearing the land', 'waiting for rain', 'shearing the sheep' and 'inspecting the crop'.

Walker Lake and Avoca Farm

Located to the south of the Narembeen Townsite is a natural lake with abundant water during winter and into summer. Wander around the lake as you take in this beautiful natural setting. The lake is surrounded by a wheelchair accessible 1.8km pathway, with two outdoor exercise equipment areas for those feeling more energetic.



A WHEATBELT WONDER

The south-west of WA (which includes the Eastern Wheatbelt) is the only internationally recognised flora biodiversity hotspot in Australia. The Wheatbelt contains more than 25% of the threatened flora in WA.

The best times to visit for wildflower displays are during July to October (late winter-spring), but remember this spectacular floral event is very much dependent on significant rainfall in late autumn and winter. The cereal crops are also ripening at this time of year with extensive yellow fields of canola.

The wildflower season is one of the Eastern Wheatbelts' most precious natural treasures attracting visitors and special interest groups annually. Woodlands come alive following significant winter rain as annual species including everlastings and orchids produce a sensory spectacular of colour and scent. To appreciate these remarkable displays up close, take the time to visit several of the many nature reserves and walk trails around the towns throughout the region

Granite outcrops, sand plain country and extensive salt lake systems give rise to a great variety of colourful flowering perennials, trees and shrubs including flora rich species of acacia, eremophila, eucalypts, grevillea and hakea to name a few abound in these habitats.

For seasonal updates on the best 'wildflower hot spots' visit www.wheatbelttourism.com/ wildflowers/current-wildflower-season or to purchase any of several wildflower field guides and identification publications available, contact the Central Wheatbelt Visitor Centre.

T: (08) 90411666 E: visitor@merredin.wa.gov.au

SALT LAKES IN THE PATHWAYS TO WAVE ROCK

Kondinin Lake

A large lake 5km west of Kondinin and after sufficient rain there is an abundance of water birds and ski and sail boat activities. A colourful interpretation panel provides interesting information on the lake history, geology, flora and fauna.

Lake Grace

Located 10km west of Lake Grace, it comprises two separate water bodies, Lake Grace North and Lake Grace South making it one of WA's biggest inland lakes. Viewed from the visitors' information bay on its western side and the lookout 2km to the west.

Lake King

Approaching the town of Lake King from the west you are greeted with astounding sights. The lake is scattered with natural scrubland and seasonal wildflowers.

Lake Magic

Situated 1km north of Wave Rock adjacent to Wave Rock Resort. The water in the lake is clear but very salty and the lake base is made of gypsum and is surrounded by beach sand.

Pink Lake

This local phenomenon is located 11km east of Quairading on the Bruce Rock Road. At certain times of the year the south side of the lake is a distinctive pink colour while the north side remains blue. Summer evaporation causes the water level to drop and salt builds up on the old tree stumps and fence posts. It is the salt that causes the pink colour once water returns to the lake.

SALT LAKES IN THE WHEATBELT WAY

Cowcowing Lake

Lies 26km to the north of Wyalkatchem on the Wyalkatchem-Koorda Road. This lake gives it name to the Cowcowing siding and covers an area of 15.000 ha.

Dowerin Lakes

Located 8km south of Dowerin, originally an ephemeral freshwater lake system and site for the original town settlement in 1895. This lake turns pink at certain times of the year and does not disappoint if looking for a pink lake experience closer to Perth.

Lake Askew

Easily accessed along the Beacon-Bencubbin Road, this lake offers magical photography opportunities especially taking in the starstudded night skies.

Lake Brown 🗟 🛧 🐕

East of Nungarin and located at the base of Eaglestone Rock off Lake Brown South Road. Enjoy great views and amenities at Eaglestone Rock.

Lake Campion 🕮 🛣

Located on Stock Road north-east of Nungarin, Lake Campion is a lake which during the wildflower season is sprinkled with pink everlastings. White winged fairy wrens inhabit the sapphire margins of the lake. A BBQ area is available by the lake on the Chandler Nungarin Road.

Lake McDermott ⑧ 本来論

Located 8km east of Bencubbin, the reserve is a combination of salt lake water system and bushland with wonderful native flora and fauna. The lake is used for skiing, kayaking and paddleboarding after good rains and water levels permit.

AGE 9 | GRANITE OUTCROP

Aranite Outerops

The granites were formed 2600-2700 million years ago. Rising abruptly from the plains, the exposed rock habitats provide protected microhabitats that collect rainwater where native plants and animals flourish. Aboriginal people maintained a cultural and spiritual connection between the outcrops, waterways and lake systems for tens of thousands of years. The granites provided elements of survival in the form of shelter, food, water, camping, ceremonies, a burial place, rock art and dreaming stories. Early Europeans saw the granites for their rainwater catchment potential and built rock walls and aqueducts to capture rainfall run-off into dams.

DARK SKIES

Add another dimension to your visit and discover the incredibly clear night skies where you can marvel at the brilliance of the spectacular Milky Way!

Beringbooding Rock.
Photo credit Simon Phillips



No camping, fires or dogs permitted in Parks and Wildlife Reserves. Wheatbelt Regional Office (08) 9041 6000.

GRANITE OUTCROPS IN THE CENTRAL WHEATBELT MAP & GUIDE SEE RELEVANT MAP FOR GRID REFERENCE LOCATIONS (e.g. A7)

Bulgin Rock Reserve A7

Halfway between Cunderdin and Meckering, turn south off the Great Eastern Highway onto Collins Road and right onto Burges Road onto the intersection of Bulgin and Burges Road. A beautiful rocky outcrop to explore with seasonal wildflowers.

Cunderdin Hill B7 7 2 3

Just south of Cunderdin, wind up the hill to this high point for extensive view of farmlands. Ideal spot for spectacular Wheatbelt sunset.

Frog Rock & Dam J6

Situated off Great Eastern Highway 25km south east of Moorine Rock. A small catchment dam is located beneath a large rock with a wave formation.

Karalee Rock & Dam L4 7 🕰 🖴 😭

This rock catchment and aqueduct built in 1897 is located 7km off the Great Eastern Highway 50km east of Southern Cross. A natural rock formation adapted to maximise the catchment, delivery and storage of rainwater that was essential in the railway development to the Goldfields.

Kellerberrin Hill D7 🗗 🏗 🕏

Off Great Eastern Highway in Kellerberrin a sealed road takes you to a scenic highpoint with seasonal wildflowers and panoramic view of surrounding countryside from the gazebo.

Keokanie Rock 14 and Karolin Rocks 13

Along the Bodallin North Road at Keokanie is the site of a well dug by Charles Hunts construction party and the rock has interesting formations of weathered granite rock. At the end of Bodallin North Road, Karolin is another interesting rocky outcrop to explore with a well and seasonal wildflowers. Between the two rock sites, there is an old school site to the west just past Corinthia West Road.

Merredin Peak Reserve & Railway Dam F6

Follow the Golden Pipeline signs to Benson Road. This early water catchment scheme provided water for both the town and railway. A rock wall was built around the contours of the peak which led to a 100m channel and into a 25million litre capacity storage dam. Interpretive signage brings the history of the water pipeline alive along two walk trails.

Totadgin Conservation Park & Hunts Well F6 2 2

Located 14km south of Merredin on the Bruce Rock Road. Two entries to carparks, one for walk trail and early surveyor C. Hunt's water wells and one with wheelchair access to the rock wave formation.

Yorkrakine Rock C5 🏙 🛣 💆

Situated 26km north of Tammin this spectacular outcrop rises 341m. A good access road to the base of the rock which is surrounded by largely untouched York gum and Jam wattle woodland. One of few remnant tracts of vegetation being an important haven for important flora and fauna.



GRANITE OUTCROPS IN THE PATHWAYS TO WAVE ROCK SEE RELEVANT MAPFOR GRID

SEE RELEVANT MAP FOR GRID REFERENCE LOCATIONS (e.g. J5)

Anderson Rock Reserve,

Twine Reserve & Gibb Rock J5

These three outcrops are all located east of the Hyden-Mt Walker Road with seasonal wildflowers, scenic points and a gnamma hole at Anderson Rock.

Hidden Hollow & Roe Dam J5 ──® # [1] \$

Hidden Hollow is a picturesque granite outcrop with walk trails and abundant flora and fauna. Roe Dam is an early water catchment and a pleasant picnic or BBQ site with toilets.

Bruce's Rock F3

Situated in a nature reserve 2km east of the townsite of Bruce Rock on the Bruce Rock East Road. There are two pioneer wells located at the picnic site and good walks are to be enjoyed over the rock outcrop.

Buckleys Breakaway 17 🛧 🕏 🛅 💆

Located 70km east of Kulin, off the Kulin-Holt Rock Road, the breakaway is a picturesque landform where erosion has cut through the orange laterite and formed spectacular white cliffs and gullies from the underlying clay. The gully is dominated by Cypress Pine, Blue Mallet and Box Poison. At the top of the "breakaway" there is a variety of interesting vegetation.

Gorge Rock E6 ∰ 🛧 🛪

Located 20km south east of Corrigin, enjoy the short walk through picturesque bushland to reach the natural rock pool, once the local swimming hole, before an Olympic pool was constructed.

Kokerbin Rock D3 III II II

Situated 40km west of Bruce Rock, this impressive outcrop is Australia's third largest monolith. Explore the natural bush tracks to discover Dog Rocks, a wave wall, caves and panoramic views.

Kumminin Rock F9 吞抗素

South east of Bruce Rock on Bruce Rock - Cumminin Road, from the car park you can explore the old school site of this early farming community or take the walk trail to the rock.

Situated 9km south east of Kokerbin Rock, a pleasant campsite amongst pristine bushland and sandalwood trees. Take a stroll along bush trails or absorb the history of the old Kwolyin town site along an interpretive pioneer trail. A popular RV camp site with campers kitchen.

Coarin Rock is under Dept. Park & Wildlife, no dogs allowed. Facilities are at Kwolyin Camp.

Toapin Weir&Rock Catchment B4 🎍 👫 🕃 🚡

An easy breezy drive 8km north west of the Quairading town site. A water reservoir with a rock climb to the top for a picturesque view of the surrounding countryside.

Wave Rock & Hippos Yawn, Hyden J6 輔元 抗 向 🛂 🚡

Located 4km east of Hyden on the Wave Rock Road. Believed to have formed over 2,700 million years ago, "the wave" stands an impressive 14m high and 110m long. It was formed by gradual erosion of the softer rock over many centuries. Carbonates and iron hydroxide caused by rain washing down the wave face form the vertical colours including greys, oranges and yellows.

The Humps & Mulka's Cave J5 排弃首策 🕏

Located 16km north of Wave Rock, its best-known feature is Mulka's Cave which holds one of the most significant Aboriginal rock art sites in WA. Two excellent walking trails and a gnamma hole.

Yeerakine Rock G7 / 1 1 2 0

Situated 12km south of Kondinin on Sloan Road. Enjoy expansive views from the summit and appreciate the workmanship of the rock catchment

established in 1927 to provide water for Kondinin. To commemorate the ANZAC centenary, a Light Horse Memorial silhouette statue has been erected on the rock which makes an amazing backdrop to the moving ANZAC Day dawn service held annually at Yeerakine Rock.

GRANITE OUTCROPS IN THE WHEATBELT WAY SEE RELEVANT MAPFOR GRID REFERENCE LOCATIONS (E.G. J8)

Baladjie Rock J8 棚 本 青 青

This extensive granite outcrop is in attractive woodland on the Koorda-Bullfinch Road 42km north east of Westonia. Climb the main rock for spectacular views of the nearby Baladjie Lake system and surrounding landscape.

Beringbooding Rock H6 抽 本 母 图 新

Located 65km north east of Mukinbudin, this site has the largest rock water catchment concrete tank in Australia. Beringbooding has an amazing balancing boulder, a huge gnamma hole and the Kalamaia Tribes paintings of hands in a cave at the rear of the rock. Two early pioneer wells are nearby.

Billiburning Rock & Reserve E4 排本無緣常

This outcrop 35km north of Beacon provides excellent views of cropping and pastoral country. A pioneer well and gnamma hole are nearby.

Billyacatting Hill & Reserve F9 🕿 🏗 🚳 🕏 💆

Located 9km north of Kununoppin this large granite outcrop has two interpreted walk trails, one loop trail around base of the rock and another to the peak for amazing views.

Danberrin Rock F10 排 本 秀 常

A pleasant drive 12km south of Nungarin on the Danberrin Road and turn right into Baird Road.

Datjoin Rock & Datjoin Well F5 🛕 🛱 🕻 📸

Travel 18km east of Beacon on the Burakin-Wialki Road to the pioneer well and camping area. Also known as "Brockman's Hide Out" where Brockman, his wife and twelve children took cover under these rock formations when he broke parole and was on the run from police in the 1960s. A narrow track entrance. No RV/caravan access.

Eaglestone Rock & Lake Brown G9 111 4 17 5 2

A spectacular natural granite tor and cave formation 20km north east of Nungarin with access off Lake Brown-South Road. Enjoy great views over Lake Brown to the south. A popular spot for rock climbing clubs.

Located 100km north of Westonia or 75km north east of Mukinbudin on the Echo Valley Elachbutting Road. The name Elachbutting means "big thing standing", appropriate for a prominent landmark with excellent views from the top. It has two spectacular colourful waves, a 40m tunnel "Monty's Pass" caused by a rockslide and a large acoustic cave named "King's Cave".

Located 5km south east of Bencubbin on Marshall Rock South Road, taking in 360° views of the surrounding cropping land from the top. Nearby, the Pergandes sheep yards are constructed from local granite slabs not far from the remains of an original settler's homestead.

Mollerin Rock D6 ∰ △ 🛱 🕏 🗟

Located 44km north of Koorda on the Kulja Mollerin Rock Road. Beautiful panoramic views from top of the rock.

 $Located\,21km\,north\,west\,of\,Koorda\,on\,Newcarlbeon\,Road.\,\,East\,\,of\,\,the\,\,campsite\,\,you\,\,will\,\,find\,\,the\,\,Newcarlbeon\,Tank\,along\,a\,walk\,trail.$

Sandford Rocks Nature Reserve J10 🕾 🚳 🕏

Located 10km north east of Westonia along Boodarockin Road, this reserve protects 806ha of granite outcrop with rock pools, wildflowers, natural woodland and a bird hide.

Talgomine Reserve G10 🚻 🛧 🕻 📸

Located 12km east of Nungarin, a large open rock area with picturesque valley between rocks.

Waddouring Dam Reserve E8 **排**本来⑧**企**會

Located 14km south of Bencubbin this water reserve is a combination of granite outcrops and bushland, perfect for hiking, birdwatching and seasonal wildflowers. Paddle water sports only, jet skis and motorised boats are not permitted.

Weira Gnamma Reserve H8 🚻 🛧 🕃 💈

Located 13km east of Mukinbudin with picturesque limestone breakaway with a rock gnamma hole. Look out for seasonal wildflowers and native fauna along the bush trail.



HELENA AND AURORA RANGE CONSERVATION PARK AND MEDICAL PROPERTY OF THE PROPERTY

This special place in the Great Western Woodlands is known as Bungalbin. It is situated 100km north of Southern Cross, adjacent to the Mount Manning Range Nature Reserve (now with National Park status, to be included as part of the proposed Helena Aurora National Park). Bungalbin comes from the Kalamaia language of the Kalamaia Kapurn people, Traditional Owners of this country. Explorer Alexander Forrest named the range after Helena Aurora Monger, the daughter of an early settler John Monger.

The range is 704m above sea level and 200m above the surrounding plain. It is the highest range for hundreds of kilometres in any direction. The range twists and turns for 10km and is made up of distinctive Banded Ironstone Formation (BIF) outcropping. Be uplifted by the spectacular scenery, ancient rocks that form outcrops, overhangs, rock faces and caves plus remarkable flora and birds especially in spring.

The track to the ranges from Koolyanobbing (60km north of Southern Cross), is called the Mt Dimer Track, which is 4WD only and road conditions vary. There are no facilities at the ranges, please take plenty of food and water and take your rubbish out with you – take only photos, leave only footprints.

Visit www.helenaaurorarange.com.au

H & A Ranges. Image Rebecca Meegan-Lowe



BRUCE ROCK

Bruce Rock Museum

Exhibits feature district lifestyle in the old bank building. Wander through the grounds to a blacksmith's shop, an authentic one-teacher school and a replica mud brick cottage with pre 1940's furnishings.

- O Johnson St
- \$ Free

CORRIGIN

Corrigin Pioneer Museum

This collection of tools and restored farm machinery includes tractors in working order. See the blacksmith's shop, the old one room school, the shearing shed and a collection of district photographs and other memorabilia that commemorates early settlers.

- Entry via Brookton Hwy
- P 0427 920 737
- Sunday 1pm-4pm, Wednesday 1pm-4pm and other days by arrangement.
- \$ Adults \$5, children FREE

CUNDERDIN

Cunderdin Museum

See Ad on next page

DOWERIN

Dowerin District Museum

View how settlers lived between 1915-1930s in a house furnished with many artefacts from the period. A saddlery shop front contains early business memorabilia and pioneer history.

- 16 Cottrell St
- P (08) 9631 1013 or (08) 9631 1056
- \$ Entry by donation

HYDEN

The Lace Place

This international collection dates back to the 1600's. It features hand-made and machined lace,

antique gowns and a wedding dress collection, including an offcut from the 1981 wedding veil of the Princess of Wales.

Miniature Soldier Museum

This amazing collection of over 10,000 pieces made with original moulds and collected by Alex Smith displayed in the series of the great wars of the eras including a 6m long display of the 1953 Coronation of Queen Elizabeth II.

Pioneer Town - Yesteryear

Memorabilia Museum situated near base of Wave Rock is the 1930s Pioneer General Store. There are memorabilia filled rooms including a garage, bedroom, general store and hotel bar.

- Wave Rock Rd
- P (08) 9880 5022
- O Daily 8:30am-6pm
- \$ Entry fee applies Purchase a special Gold Pass for admission to all Hyden's museums and collections.

Wave Rock Wildlife Park

The Wildlife Park houses a wide range of Australian animals and exotic birds in a natural bush environment. See white kangaroos, golden possums, hairy nosed wombats and get up and personal with the friendly koalas.

- Wave Rock Visitor Centre
- P (08) 9880 5182
- O Daily 9am-5pm
- \$ Entry fee applies

KELLERBERRIN

Pioneer Museum

Folk museum featuring local memorabilia is located in the old agricultural hall (built 1897). A key can be obtained from the shire office. Pioneer Park has a display of farming implements and machinery.

- Onr Leake & Bedford St
- P (08) 9045 4006
- Sun 10am-12 pm and by appointment on Mon to Fri
- \$ Gold coin donation

KOORDA

Koorda and Districts Museum

Housed in the old hospital buildings, the museum features displays of medical instruments and hospital equipment together with early settler's personal effects, equipment, photographs and machinery.

- Ninghan Rd
- P (08) 9684 1081
- ⊕ By appointment
- \$ Entry fee applies

Koorda Motor & Military Museum

This museum has an extensive private collection of motor, garage and military memorabilia from original classic and muscle cars, models and military displays from the Boer War to Afghanistan.

- 28 Allenby St
- P 0429 080 258
- ⊗ By appointment
- \$ Entry fee applies

KULIN

Butler's Garage (Kulin Museum)

Originally operating as Butler's Garage, this 1920s building has been restored to house the Shire's museum.

- 77 Johnston St
- P (08) 9880 1009 or 0408 462 484
- Wednesday & Saturday or by appointment (08) 9880 1058
- \$ Gold coin donation

LAKE GRACE

Australian Inland Mission Hospital Museum

One of three remaining Australian Inland Mission Hospitals and the only one in WA, this museum will take you back to some of the old style medical wards and artefacts of an early 20th century rural hospital.

- Parking off Stubbs St
- P (08) 9865 2140
- ♥ By appointment
- \$ Donations welcome

MERREDIN

Merredin Military Museum

A vast collection of memorabilia, uniforms and vehicles (some restored to working order) from WWI onwards. A prized exhibit is "huey" a former RAAF and Army Aviation Iroquois UH-1H helicopter.

- Great Eastern Hwy
- P 0429 411 204
- O Daily 10am 3pm
- \$ Entry Fee Applies

Merredin Railway Museum See ad below.

- Merredin -Merredin Railway Museum

Visit the Merredin Railway Museum, one of WA's most complete and authentic group of Railway Buildings that demonstrate functions and a past way of life, including the iconic signal tower which boasted 95 levers that operated the rail system, the 1897 locomotive that hauled the Kalgoorlie Express, and displays and memorabilia telling stories of how the railway shaped Merredin, the early settlers, pioneer women and much more.

Open: Mon-Sun: 11am-2pm. Closed: Xmas Day, New Year Day, Good Fri.

Admission: Entry Fee Applies. Availability of Volunteers may change opening days and hours without notice.

Great Eastern Highway adjacent to Merredin Town Centre

- **T:** 0417 860 046
- E: merredinmuseum@gmail.com



NAREMBEEN

Narembeen Grain Discovery Centre

A modern state of the art interpretive discovery centre focusing on the story of WA's grain industry from the paddock to the plate. The Centre features visual and interpretive displays on the agriculture industry.

- Cocated within the Narembeen Roadhouse
- P (08) 9064 7315
- \$ Gold coin donation

Narembeen History Centre

This museum contains a visual history of the district and includes photographs of early pioneer practices. Extensive files of Narembeen family history are also kept here.

 Latham Rd (Old Road Board building, near the Town Hall)

RSL Hall Museum & Machinery Museum

This museum contains an interesting mix of photos and antiques from our pioneers. The outdoor museum displays old farm machinery and implements.

Savage St

Old Church Museum

The Old Church Museum was formerly St Paul's Anglican church consecrated in 1929 and opened as a museum in 1969. Restored in 2022 it is a memorial to the pioneer women of the Narembeen district.

♥ Longhurst St

War Museum

Initially built as a spotters post for the Air Observers Corp for observing enemy planes in WWII and later used as an infant health clinic. Officially opened on 25th April 2015 as a museum to mark the Centenary of ANZACs, the hut contains many exhibits of war memorabilia.

- O Longhurst St
- i For Narembeen museum tours the Narembeen CRC (08) 9064 7055 will direct you to a volunteer for an in-depth tour or obtain their telephone numbers at any of the venues.

NEWDEGATE

Hainsworth Museum

The general store and tearoom was designed by Charles Hainsworth, its first owner, and was built by a ships' carpenter. Operating from 1934 until 1972, now a memorable example of a 1950s store and recollections of a building at the heart of the community.

- Corner of Mitchell and Collier Sts
- P 0409 606 207
- ⊗ By appointment
- \$ Gold coin donation

NUNGARIN

Mangowine Homestead

Once an important wayside stop for the travellers to the goldfields, this settler homestead is one of the best preserved examples of early farm homesteads (c.1876) in the Eastern Wheatbelt. An interpretive walk trail takes you from the homestead to a complex of wayside inn, cellars, wells and the site of an old barn and family grave. A RV friendly destination, caravans and camping welcome.

- 737 Karomin North Rd 14km north of Nungarin
 - P (08) 9046 5149 or 0427 190 795
- \$ Entry fee applies

Nungarin Heritage Machinery and Army Museum Inc

Housed in a massive ex-army workshop that played a vital role in the defence of Australia during WWII. There is an impressive 10th Light Horse display, armoured vehicles and military equipment and a huge range of agricultural equipment that reflects the lives of our Wheatbelt pioneers.

- 26 Second Ave
- P (08) 9046 5040
- E nungarinheritage@bigpond.com
- Daily 9am-4pm
- \$ Entry fee applies

SOUTHERN CROSS

Yilgarn History Museum

The Museum is housed in the oldest (1890's) civic building east of York where Paddy Hannan took out his Miner's Right and Arthur Bayley registered his Coolgardie claim. See a working model of a gold battery, a camel wagon, a fascinating collection of minerals, machinery, photographs and domestic memorabilia and more.

- 26 Antares St
- Visit the Shire website for opening hours: www.visit.yilgarn.wa.gov.au/
- \$ Entry fee applies

WESTONIA

Hood-Penn Museum

Located in a Façade of the original Club Hotel, the Hood-Penn Museum boasts a variety of social history scenes, complete with lifelike mannequins reflecting the early days in Westonia. The museum also includes a mine tunnel with blast simulation that aims to replicate work life in an early Westonia gold mine.

- ♥ Wolfram St
- P (08) 9046 7063
- Mon to Fri 9am-4:30pm Sat to Sun 10am-12pm
- \$ Entry fee applies

WYALKATCHEM

Wyalkatchem CBH Agricultural Museum See ad below.

YELBENI

Yelbeni Centenary Museum

An informative collection of local history through photos, plaques and vintage farm machinery.

- O Goomalling-Merredin Rd
- P (08) 9682 5012
- Keys can be collected from Yelbeni Store, Mon-Fri 8am-5:30pm, Sat to Sun & P/H 8am-10:30am



Cunderdin Museum - No.3 Pump Station







Engineered by CY O'Connor and built in 1902, the Golden Pipeline is one of Australia's greatest engineering feats.

- Vintage Machinery
- Golden Pipeline Heritage Trail
- Meckering Earthquake
- Goldfields Railway Dining Car

Open daily 10am - 4pm

100 Forrest Street, Cunderdin **T**: (08) 9635 1291

E: museum@cunderdin.wa.gov.au







- Wyalkatchem -

Wyalkatchem CBH Agricultural Museum







The Wyalkatchem CBH Museum and School House Museum are fine examples of agricultural history and memorabilia related to life in the Central Wheatbelt during the twentieth century, containing over 1,000 items on display, including some very rare tractors restored to original condition.

Open 7 days a week.
Weekdays from 9am - 4.30pm,
Access via The Bushell (CRC),
Weekends from 10am - 4pm via main entry.
Railway Terrace, Wyalkatchem.
W: www.wyliemuseum.com





RV FRIENDLY TOWNS

Providing amenities and services that welcomes the RV traveller.

BEACON

Casual Parking & Dump Point: Lucas St, opp Beacon Co-op Short & Long Term Parking: Beacon Caravan Park, Lucas St Cost: \$11pn u/p, \$26pn pwr Potable Water: Beacon Caravan Park, Lucas St

BENCUBBIN

Casual Parking: Monger St Short & Long Term Parking: Bencubbin Caravan Park Koorda-Bullfinch Rd Cost: \$11pn u/p, \$26pn pwr Dump Point & Potable Water: Bencubbin Caravan Park, Koorda-Bullfinch Rd

BRUCE ROCK

Casual Parking: Johnson St Short Term (Free 48hr) Near old tennis courts, 59 Dunstal St. Dump Point & Potable Water: Bruce Rock Caravan Park, Dunstal St

DOWERIN

Casual Parking: Stewart St Short Term Parking: Cnr East & Fraser Sts Long Term Parking: (Free) Minnivale campground (12km east of Dowerin) Dump Point: Stewart St & Minnivale campground Potable Water: Redding Rd

KONDININ

Casual Parking: Jones St, opp Town Hall, Big Rig to 11m Short Term Parking: (Free 24hr) Town Hall parking area 25 Jones St, Big Rig to 11m Dump Point & Potable Water: Kondinin Caravan Park, 32 Gordon St

KOORDA

Casual Parking: Railway St Short Term Parking: Memorial Hall Car Park Cnr Allenby & Birdwood St, Cost: \$5 pn pay at Shire Office Long Term Parking, Dump Point & Potable Water: Koorda Caravan Park, Scott St

KULIN

Casual Parking, Dump Point & Potable Water: Johnston St, South Side Short & Long Term Parking: (Free 72hr) Kulin Discovery Zone Johnston St, vehicle access opp the Memorial Hall

LAKE GRACE

Casual Parking: Stubbs St Short Term Parking: Lake Grace Caravan Park, Cnr Mather St & Dewar St Cost: \$5pn or full amenities \$30pn Dump Point: Sport Precinct, Stubbs St Potable Water: Lake Grace Caravan Park Mather St (fee applies)

MECKERING

Casual Parking, Dump Point & Potable Water: Memorial Park & public toilets, Gabbedy Pl Short Term Parking: (Free 24hr) Memorial Park

MERREDIN

Casual Parking: East & west ends of Barrack St car park, (6am-6pm) Short Term Parking: (Free 24hr) Merredin Peak Reserve, Benson Rd. Pets on a lead Dump Point: Merredin Tourist Park,

2 Oats St

Potable Water: (Donation)

Central Wheatbelt Visitor Centre

MUKINBUDIN

Casual Parking: Strugnell St Short & Long Term Parking, Dump Point & Potable Water: Mukinbudin Caravan Park, 25 Cruickshank Rd Cost: \$20 u/p, \$35 pwr

NAREMBEEN

Casual Parking: Adjacent to Apex Park on Currall St Short & Long Term Parking, Dump Point & Potable Water: (Free 72 hr) Narembeen Caravan Park for fully selfcontained RV's

NUNGARIN

Casual Parking: Railway Ave Short Term Parking, Dump Point & Potable Water: Nungarin rest area, Railway Ave

Long Term Parking: Recreation ground Cost: \$25pn u/p, \$30pn pwr, pay at shire office

QUAIRADING

Casual Parking: Heal St Short Term Permit Parking: Greater Sports Ground, Travellers Rest Area - \$5.50pn (96hr) Long Term Permit Parking: Toapin Weir Campsite - \$5.50pn Dump Point & Potable Water: Winmar Rd (behind public amenities block)

SOUTHERN CROSS

Casual Parking: Antares St & Achernar St Short Term Parking: (Free 24hr) Old Information Bay, cnr Gt Eastern Hwy & Three Boys Rd, west of Southern Cross Dump Point & Potable Water: RV service facility Cnr Achernar & Sirius Sts

TRAYNING

Casual Parking: Railway St & Twine St Short Term Parking, Dump Point & Potable Water: Trayning Caravan Park, Bencubbin-Kellerberrin Rd Cost: \$7.50pn u/p & \$22pn pwr pay at shire office

WESTONIA

Casual Parking: Wolfram St Short & Long Term Parking: St Luke's Church, 69 Wolfram St. Pets on lead. Dump Point: Cnr Westonia-Carrabin Rd & Boodarockin Rd Potable Water: Westonia Caravan Park, Wolfram St

RV

RV FRIENDLY DESTINATIONS

A tourist attraction, homestead or country pub that caters for RV travellers.

LAKE KING

Casual Parking: Rest a While in the town centre.

Dump Point: Newdegate/Lake King Rd at the public toilets opposite the general store.

No potable water.

Short and Long Term Stays:
Lake King Caravan Park.

MANGOWINE HOMESTEAD

Contact: (08) 9046 5149 Short & Long Term Parking: Karomin Rd (14km north of Nungarin) Cost: \$15 u/p, \$20pwr Length of stay negotiable.

NEWDEGATE

Dump Point: Behind the public toilets off Maley St.
No potable water.
Casual Parking: Pioneer Park in town centre.
Short and Long Term Stays:
Newdegate Motel & Caravan Park.

VARLEY

Short Term Parking: (48hr) Varley Chicken Ranch, Cr Seward & Pitt St Cost: Donation box on site.

TRAVELLING WITH YOUR PET



Southern Cross Dog Park has a fully fenced and gated obstacle course, agility exercise equipment, a water fountain, drinking bowl and bench seating for the owners. Located at the corner of Achernar and Sirius Sts, with plenty of RV parking.



COMMODATION:

Our picks for your best Wheatbelt getaway offering a range of accommodation from Country Pubs, Motels, Farmstays, Self-Catering Units & Houses, B&B's and well serviced Caravan Parks in pleasant settings, take your pick!

REACON

DEACOIT	
Beacon Caravan Park	0407764306 🛅
BENCUBBIN	
Bencubbin Caravan Park	(08) 9685 1202 📸
BRUCE ROCK	

Bruce Rock Caravan Park

Bruce Rock Chalet

CORRIGIN	
Corrigin Caravan Park	0428 178 121 🚡
The Maine Guest House	0427 772 323

DOWERIN

Dowerin Short Stay	
Accommodation	(08) 9631 1202

HYDEN

The Cottage	0400 488 821
The Bungalow	0400 488 821
The Silos	0400 488 821
The Camp	0400 488 821
Wave Rock Caravan Park	(08) 9880 5022 🚡
Wave Rock Hotel Motel	(08) 9880 5052
Wave Rock Resort	(08) 9880 5022

KELLERBERRIN

Kellerberrin Caravan Park	0428 138 474 🚡
---------------------------	----------------

KONDININ

Kondinin Caravan Park & Chale	ets (08) 9889 1006 📓
KOORDA	
Dukin Short Stays	(08) 9682 1005
Koorda Caravan Park &	
Yalambee Units	(08) 9684 1219 📸
Koorda Hotel	(08) 9684 1226

KULIN

(08) 9061 1377 0459 490 053

Kulin Caravan Park	0439 469 850 🚡
Kulin Community Hub Hotel/Motel	(08) 9880 1201
Steve's Ameli Cottage	0412 654 198
Steve's Retreat Kulin	0412 654 198

KUNUNOPPIN

MECKERING

11011011111	
Ironbark Farmstay	0427170629

MERREDIN

Barking Salmon Farmstay	0460 002 543
Merredin Motel	(08) 9041 1886
Merredin Oasis Hotel	(08) 9041 1133
Merredin Plaza All Suites	(08) 9041 1755
Merredin Tourist Park	(08) 9041 1535 🚡
Olympic Motel	(08) 9041 1588
The Lodge at Little Rock	0478 640 155 🔝
The Merredin Treasury	0400 412 239

MUKINBUDIN

Mukinbudin Caravan Park	0429 471 103	7

NAREMBEEN

Narembeen Caravan Park	(08) 9064 1308 🚡
------------------------	------------------

NEWDEGATE

Newdegate Motel and Caravan Park	(08) 9871 1685	ě
----------------------------------	----------------	---

NUNGARIN

Nungarin Caravan Park	(08) 9046 5006 🚡
The Woolshed Hotel	(08) 9046 5084

QUAIRADING

Quairading Caravan Park	(08) 9645 2400 🚡
The Quairading Hotel	0421958494

SOUTHERN CROSS

Nulla Nulla Farm Retreat	0428 498 010
Southern Cross Caravan Park	
& Sandalwood Lodge	(08) 9049 1212 🚡

TRAYNING

Trayning Caravan Park	(08) 9683 1001 🚡	1
Trayriirig Caravarri ark	(00) 3003 1001	

WESTONIA

Westonia Caravan Park	(08) 9046 7063	Ħ

WYALKATCHEM

Wyalkatchem Heritage	
Railway Barracks	(08) 9681 1166
Wyalkatchem Hotel	(08) 9681 1210
Wyalkatchem Travellers Park	0477 013 012 😭

PET FRIENDLY NOTE

Caravan Parks displaying the pet friendly symbol are limited to caravan sites ONLY and do not apply to the parks onsite accommodation. number of pet friendly rooms in the Wheatbelt. Moi info www.wheatbelttourism.com/accommodation

Please Note - Not all accommodation and places to eat options in the Eastern Wheatbelt are listed. Visit wheatbelttourism.com/accommodation for more information.

PLACES TO EAT

Recommendations for a hearty pub meal, coffee and cake or dine-in

HYDEN

Bush Bakehouse and Café	(08) 9880 5678
Bush Bistro/Sandalwood Restaurant	(08) 9880 5052
Hyden Roadhouse	(08) 9880 5068
Wildflower Shoppe Country Kitchen	(08) 9880 5182

KELLERBERRIN

Succulent Foods Café (08) 9045 5350

KOORDA

(08) 9684 1226 Koorda Hotel

KULIN

Kulin Community Hub Hotel/Motel (08) 9880 1201

MERREDIN

Wild Poppy Café 0435 013 780

NAREMBEEN

The Narembeen Co-op Café 0447 403 373

NUNGARIN

The Woolshed Hotel (08) 9046 5084

QUAIRADING

The Quairading Hotel 0421958494

WYALKATCHEM

(08) 9681 1210 Wyalkatchem Hotel

ATTRACTIONS, TOURS & EXPERIENCES

Engage in a unique experience

HYDEN

Katter Kich Gallery and Tours 0477 771 548

MERREDIN

0400 707 770 Merre Local Njaki Njaki Aboriginal Cultural Tours 0407 984 470

NAREMBEEN

Wadderin Wildlife Night Tours **Book Online**

OTHER SERVICES

For your personal indulgence and wellbeing needs

MERREDIN

Leon Baker Jewellers (08) 9041 1340 Merredin Pharmacy (08) 9041 1311

ELECTRIC VEHICLE CHARGING

These Wheatbelt towns offer EV charging points at the following locations.

BRUCE ROCK

Bruce Rock Remembrance Park, Johnson St

CORRIGIN

Corrigin Hotel 17 Walton St

Corrigin Windmill Motel, Brookton Hwy

HYDEN

Hyden Roadhouse, Marshall St

KULIN

Public Amenities, 49 Johnson St

LAKE GRACE

Lake Grace Roadhouse, 96 Stubbs St

MERREDIN

Central Wheatbelt Visitor Centre, Barrack St Merredin Rec Centre, Bates St

SOUTHERN CROSS

Southern Cross Oval, 98 Spica St



- Bruce Rock - Bruce Rock Chalet

The Bruce Rock Chalets offers clean affordable accommodation with comfortable beds, linen, air-con, heating, fridge, toaster, kettle and TV.

- 1 x 3 bedroom self-contained house with king, queen & double bedrooms
- 1 X king bedroom with en-suite (part of the house but separate entrance)
- 2 x king single bedroom chalets with ensuite
- 1x queen bedroom chalet with ensuite
- 1 x family chalet with king bedroom ensuite, kitchenette and fold out sofa

Additional facilities: pet friendly, laundry, BBQ access, ample parking with space for trucks.

141 Butcher St, Bruce Rock WA 6418

- T: 0459 490 053
- E: nina.mcgellin@hotmail.com
- W: www.brucerockchalet.com







- Nukarni -Barking Salmon Farm Stay

The perfect base from which to explore the central Wheatbelt and experience true country hospitality. Accommodation for up to six people

in a very comfortable, fully self-contained 3-bedroom 2-bathroom house. Breakfast provisions are included. There is a well equipped kitchen, BBQ, TV, DVD player and washing machine. Enjoy seasonal farm activities for the young and young at heart plus spectacular sunrises, sunsets and the clearest night skies.





- 41 Last Road Nukarni, WA 6480
- T: 0460 002 543
- E: info@barkingsalmonfarmstay.com.au
- W: www.barkingsalmonfarmstay.com.au
- (1) (a) barkingsalmonfarmstay

- Dukin / Koorda - **Dukin Short Stays**

Enjoy a peaceful, safe, quiet, clean and environment friendly stay in one of the houses on our 56-acre non-smoking property, with 3600 hilltop views and perfect dark night sky for stargazers. There's a giant board and game pieces. Working with NRM on an ongoing project, to revegetate and restore the natural bushland to encourage native birds and animals back

to the area. Guests have been treated to the joys of seeing birds nesting and wandering Echidnas across our paths.

667 Cooper Road Dukin, Koorda WA 6475

T: (08) 9682 1005

T: 0474 985 837

E: info@dukinshorttermstay.com.au

W: dukinshorttermstay.com.au



- Merredin - Merre Local

Home to Merre Granola, WA's award winning granola, Merre Local offers you a taste of local produce including granola, meats, honey, oil, jams, Wheatbelt food gifts & more. Meet the Makers events are on regularly, learn how local produce is grown & processed or pick up a local food collection picnic box to complement your weekend or stopover.



- **T**: 0400 707 770
- E: orders@merre.com.au
- W: www.merre.com.au
- Merregranola
- 1 merrelocal





- Kununoppin -Rosevale Homestead Farmstay/B&B

A stay at Rosevale Homestead will introduce you to the tranquility and beauty of our wonderful region. Located just 10km south of Kununoppin, come and enjoy home cooked meals along with genuine, warm and friendly hospitality. Please call prior as bookings are essential.

E: rosevalehomestead@gmail.com

W: www.rosevalehomestead.net.au





- Newdegate -Newdegate Motel and Caravan Park

Offering an incredibly spacious, relaxing and quiet campground which has a range of powered and non-powered sites to suit caravans, camper vans, motor homes and tents, with camp kitchen and ablution block. We are pet friendly and only a short walk to town. Our motel rooms are air conditioned and fully self-contained, with TV, microwave, tea and coffee facilities. We have a 2-bedroom cottage, which is just great for travelling families, and budget cabins available. Our shop offers essentials and some British and New Zealand snacks. Free BBQ facilities and friendly service.

201 Newdegate Road North, Newdegate WA 6355

- T: (08) 9871 1685
- M: 0428178734
- E: newdegatecpark@outlook.com







- Merredin -<u>Cummins T</u>heatre

Built in 1928, Cummins Theatre has been a cultural hub for live theatre, dance and music in the Central Wheatbelt of WA for close to 100 years. The theatre is a multipurpose performance venue owned and operated by the Shire of Merredin, offering a diverse range of works by professional touring companies, in house productions by Merredin Repertory Club and community events. One of the last interwar-classical style theatres still operating as a live performance space today, the building was

permanently entered on the State Register of Heritage Places in 1996.

Open Mon-Fri 8.30am - 4.30pm Tours available on request. 31 Bates Street

T: (08) 9041 3295

W: www.cumminstheatre.com.au



- Tammin -**Shire** of Tamm<u>in</u>

Located 184km east from Perth on the Great Eastern Highway. Tammin is a classic Wheatbelt town distinguished by iconic silos along the railway line. The Shire includes settlements of Bungulla and Yorkrakine with a population of 450 and covers an area of 1,087km². Enjoy the lush green Memorial Park with public conveniences and playground. RV sites and dump point are located at the Donnan Park Oval. As an RV Friendly Destination Tammin welcomes you to stay and explore Charles Gardner Nature Reserve, Kadjininy Kep, Hunts Well and Yorkrakine Rock. Contact the Shire for RV booking information.

1 Donnan St, Tammin WA 6409

T: (08) 9637 0300

E: admin@tammin.wa.gov.au

W: www.tammin.wa.gov.au





- Nungarin -**Nungarin Caravan Park**

Nestled in the heart of the north east Wheatbelt, the Nungarin Caravan Park is located next to the Nungarin Community Recreation Centre. Featuring room to power up 22 caravans at a time, with more space for those not needing power, Nungarin is the perfect base to setup and explore the beautiful surrounds. Easy access to toilets and showers all at an affordable price.





Shire of Nungarin Railway Avenue, Nungarin T: (08) 9046 5006 E: cso1@nungarin.wa.gov.au



- Southern Cross -Southern Cross Caravan Park

Conveniently located on Great Eastern Hwy, within walking distance of town centre, dog park, outdoor fitness centre and free community pool. We offer 5th wheeler premium and drive-through bays, spacious tent

sites, recently refurbished ablution block and an ensuite disability site and free wifi in parts of the park. The Sandalwood Lodge has fully equipped air-conditioned motel style rooms.

Accom: (2 Types) \$85 - \$180

Site: \$16 - \$35

GPS: South 13°13.44 East 119°20.11 10 Coolgardie Rd (Great Eastern Hwy) Southern Cross 6426

T: (08) 9049 1212

E: caravanpark@yilgarn.wa.gov.au





- Trayning -Trayning Caravan Park

The Shire of Trayning relocated our caravan park to its new location on Bencubbin/Kellerberrin Road back in 2009. We are constantly working to offer good amenities for those wanting to camp or enjoy the luxury of their

own caravan at the Trayning Caravan Park. With drive through powered sites, (each with their own artificial turf), clean ablutions, camper's kitchen, laundry, BBQ's, grassed area, free Wi-Fi, great recreation facilities and much more. This quaint little spot really is the peace and quiet you've been looking for. For more information or bookings, call the Shire Admin Office.



Shire of Trayning, Railway St, Trayning WA 6488

T: (08) 9683 1001

E: admin@trayning.wa.gov.au





- Wyalkatchem -Wyalkatchem Travellers Park

The Wyalkatchem Travellers Park has reopened under friendly new owners Michelle and Brendan. This privately owned, pet friendly park consists of 8 recently upgraded private ensuite sites, 14 powered sites and 10 self-contained sites. The spotless shared ablutions are modern ensuite style. The "Kevin Jones Camp Kitchen" has a free electric BBQ, fridge, microwave and other items upon request. Coin operated laundry available with plenty of line space for drying. This quiet and tranquil

park provides a great spot to wind down and base yourself whilst exploring the "beaut" Wyalkatchem hinterland. Contact the park direct for bookings.

Lot 408 Hands Drive/Goomalling-Nungarin Rd

T: 0477 013 012

E: caravan@wyliepark.com.au

Wyalkatchem Travellers Park





- Dowerin -**Dowerin Short Stay Accommodation**







A hidden gem in the Wheatbelt with quality, comfortable accommodation for business and leisure travellers, located a short stroll to local amenities and attractions.

- One bedroom self-contained units with full kitchen
- Studio rooms with kitchenette, 1 with disabled access
- Powered caravan/camper sites with hardstand
- Sites for caravans/campers who are self-sufficient
- Drive-through hardstand caravan sites
- Grassed tent sites with power
- Modern ablutions & laundry facilities
- Camp kitchen & alfresco dining area
- T: (08) 9631 1202 | A/H: 0429 311 202
- E: dowshire@dowerin.wa.gov.au
- W: dowerinaccommodation.com.au
- dowerinaccommodation
- Dowerin Short Stay Accommodation & Caravan



Wheatbelt Way

DOWERIN



Free WiFi, Air-conditioned rooms, BYO restaurant onsite.



Nestled amongst the giant gumtrees, off the highway and across the railway, our 11 room motel, offers guests a comfortable home away from home. There is a BYO restaurant onsite, for guests to enjoy an evening meal and free Wi-Fi, air-con and smart TVs in all the rooms.

30-34 Gamenya Avenue, Merredin WA 6415 T: (08) 9041 1886 | E: reception@merredinmotel.com W: www.merredinmotel.com | merredinmotel

- Shire of Koorda -Koorda Accommodation & Drive in









Koorda Caravan Park

Enjoy a relaxing stay with natural bush surrounds with your choice of a powered, unpowered or grassed tent sites. Facilities include campers' kitchen, universal access ablutions, washing machine and dryer.

Yalambee Units

Eight brand new, two bedroom self-contained units located within walking distance to the swimming pool and town centre, including two universal access units. Shared BBQ facilities and all linen and towels

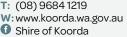
Koorda Drive In Theatre

One of only three left in WA, the Koorda Drive In has recently been renovated with a new Retro Café area and a brand new digital system installed to enhance the picture and sound quality. With up-to-date monthly movie releases in authentic 1950's surroundings, the Drive In is not only a great family fun night out with hot food and refreshments, but overall a truly memorable and unique experience!

Facebook: Koorda Drive In


T: (08) 9684 1219

W: www.koorda.wa.gov.au









Located on the main street of town, the historic Koorda Hotel has been offering meals and accommodation since 1925. Nightly and long term stay rates available.

- Reverse cycle air-conditioned rooms
- Balcony access on selected rooms
- Continental style breakfast included
- Dine in and take away meals
- Events catered for
- · Pet friendly beer garden

29 Railway Street, Koorda, WA, 6475

T: (08) 9684 1226

E: hello@koordahotel.com.au

W: www.koordahotel.com.au



- Quairading -The Quairading Hotel









Established in 1908, The Quairading Hotel is the oldest surviving building in Quairading. Downstairs you'll find the Front Bar, Back Bar and Beer Garden, with a classic pub menu and daily specials available for lunch and dinner every day. Upstairs, in the extension built in 1927, you'll find the accommodation. We have one private access balcony queen bed ensuite room, three queen ensuite rooms, one double bedroom with the use of the communal bathroom and three twin single bedrooms with use of the communal bathroom in the guest area. Recent new ownership has led to renovations of the main front room, revealed through the re-established old entrance. Come in for a cool drink, warm welcome and cosy stay.

Dog friendly and children's activity area. 43 Heal Street, Quairading

T: 0421 958 494

E: thequairadinghotel@gmail.com

W: www.thequairadinghotel.com.au

thequairadinghotel











"Where the Wheatbelt meets the Goldfields"

Visit Westonia and take a step back in time with the historic facades and Hood-Penn Museum. Take a walk along the nature trail through 4,000ha of natural woodlands or take a picnic at one of several nature reserves with spectacular rock formations including Elachbutting & Baladjie. You can view an operational gold mine from the Edna May lookout. Westonia Shire Caravan Park comes complete with clean, tidy ablutions and camper's kitchen.

The Park is budget friendly with 14 x powered sites from \$20/night, 3 powered tent sites and overflow facilities available.

Corner Kaolin & Wolfram St, Westonia

T: (08) 9046 7063

E: library@westonia.wa.gov.au


W: www.westonia.wa.gov.au







VESTONIA



Only 200km east of Perth on the Great Eastern Highway, discover the start of the outback wildflower country. Meander along the heritage walk, which takes you through the towns landscaped main street, past historic buildings, and churches, concluding at the stunning Kellerberrin Hill Lookout. The redeveloped Centenary Park offers a nature-play playground, skate park and grassed area with a BBQ facility. This park will be fun for the whole family! The countryside surrounding Kellerberrin offers rocky outcrops and scenic hills to climb, offering breathtaking panoramic views. The Kellerberrin Caravan Park offers powered sites, cozy rooms with shared facilities, 20 self-contained units, modernised kitchen, toilet block and Wi-Fi. Have you booked your stay?

Check us out on wikicamps.com.au | For further information, contact:

Phone: (08) 9045 4006 | Caravan Park: 0428 138 474

Email: shire@kellerberrin.wa.gov.au | Web: www.kellerberrin.wa.gov.au



Just 156kms from Perth, the privately owned Cunderdin Tourist Park is great for your next country retreat or stopover. Stay cool under the shade of our trees during summer or huddle around our firepit in winter.

What's on offer

- 22 powered drive-thru sites
- Comfy cabins, single units with ensuites
- Deluxe Chalets
- Modern ablutions, incl. disabled facilities
- Laundry facilities
- Well appointed camp kitchen & BBQ
- Short walk to town centre
 - Pets accepted on sites only



With a great community spirit, rich agricultural history and plenty of services and facilities on offer, the Shire of Bruce Rock is an ideal country town to raise a family.

admin@brucerock.wa.gov.au
For more information visit our
website

www.brucerock.wa.gov.au or find us on Facebook



- Luxury 1 & 2 Bedroom Villas
- Budget Ensuite & Non-ensuite Rooms
- Caravan & Camping Sites



Discover the Wheatbelt ... just 260km from Perth

Merredin Tourist Park offers everything from camping through to luxury villas. The Park is a short stroll from the centre of town which offers facilities such as supermarkets, bowling club, golf club, hospital, post office and more.





Begin and end the day with breathtaking sky displays and forever changing landscapes. Corrigin will delight you with rich history, abundant nature reserves in spring, and the charm of country hospitality.

CORRIGINS

RV CORRIGIN IS A RV FRIENDLY TOWN

P: 9063 2778

55 Larke Crescent, Corrigin WA 6375







WWW.COMEEXPLORECORRIGIN.COM



Situated in the heart of WA's Golden Outback, the Kondinin Shire is located 273km east of Perth. Kondinin, Karlgarin and Hyden boast fertile farmlands, spectacular woodlands, starry nights, majestic salt lakes, amazing granite outcrops - including the famous Wave Rock, and colourful wildflowers during Spring. For walking enthusiasts, the Shire offers

many different natural walking trails through local bushland and granite outcrops as well as local town walks showcasing fantastic community public artwork. With some great spots to stay to suit your needs including a hotels, B&B, resort, caravan parks, modern chalets or camping areas and some top places to eat, the Shire is your perfect getaway.

OUR LOCAL EVENT CALENDAR INCLUDES:

- 25th April 2023 the moving Anzac Day Dawn Service at Yeerakine Rock, Kondinin.
- October 2023 Kondinin Annual Art Show
- September Long Weekend Hyden Markets & Wave Rock Weekender

CONTACT THE SHIRE OF KONDININ ON (08) 9889 1006 www.kondinin.wa.gov.au or find us on Facebook.



Beacon & Bencubbin Caravan Parks





Both Parks are located on the edge of each town providing peaceful and secluded settings. The Parks offer cabins, single ensuite units, powered and unpowered sites as well as camper kitchens, barbeques, laundries and disabled facilities for your convenience.



Bencubbin Caravan Park

Call (08) 9685 1202 or book online at www.mtmarshall.wa.gov.au



Beacon Caravan Park

Call 0407 764 306 or book online at www.mtmarshall.wa.gov.au

MUKINBUDIN CARAVAN PARK

Welcome

UNIQUE SHEARING SHED-THEMED CAMPERS KITCHEN. INDUSTRY LEADING ABLUTIONS WITH ENSUITES. IDEALLY SITUATED ADJACENT TO SWIMMING POOL, RECREATION OVAL, GOLF COURSE AND A SHORT WALK

TO THE MAIN SHOPPING AREA.

- Powered & unpowered sites
- 2 x fully self-contained park homes
- 4 x comfortable barracks
- 3 x houses sleeping max 8 people
- Free NBN Wi-Fi, camp kitchen
- Dump point facilities
- Free pool entry (in season)









T: 0429 471 103

E stay@mukinbudin.wa.gov.au

W: www.mukinbudincaravanpark.com.au

25 Cruickshank Road, Mukinbudin









Narembeen - Together we grow

Lea atto T T War a ee N N red do D P W W N do of

Located strategically between Wave Rock and the Great Eastern Highway and only 286km east of Perth, Narembeen is predominantly an agricultural town which offers vibrant scenery that reflects Australia's true farming lifestyle.

The Grain Discovery Centre, a modern interpretive museum, tells the story of WA's grain industry from the paddock to the plate. During the spring and autumn months Wadderin wildlife night tours on the electric bus within an enclosed wildlife sanctuary will delight all ages.

Nature enthusiasts will appreciate the undisturbed beauty of the many stunning reserves with nature trails that take in tall salmon gums, native animals and during spring – splendid wildflowers. Attractions include Roe Lookout, Roe Dam and Hidden Hollow.

Pick up a bargain as you wander through the Narembeen Community Shed which features local craft works created by talented local residents.

Narembeen offers top class facilities including a supermarket, hotel, motel, doctor and hospital. The RV Friendly Caravan Park is the perfect spot to stop, offering powered sites, modern cabins, ablution block and BBQ.



Shire of Narembeen: T: (08) 9064 7308 E: admin@narembeen.wa.gov.au W: www.narembeen.wa.gov.au

Narembeen CRC: T: (08) 9064 7055 E: crcreception@narembeen.wa.gov.au W: www.narembeen.wa.gov.au



Shire of Yilgarn - "Visit the Southern Cross Skies"

Southern Cross → Bullfinch → Bodallin → Marvel Loch → Moorine Rock



Located 368km east of Perth and 225km west of Kalgoorlie, Southern Cross, the hub of the Shire of Yilgarn is often referred to as the gateway to the Goldfields or alternatively the gateway to the Wheatbelt depending on which way you are travelling along the Great Eastern Highway.

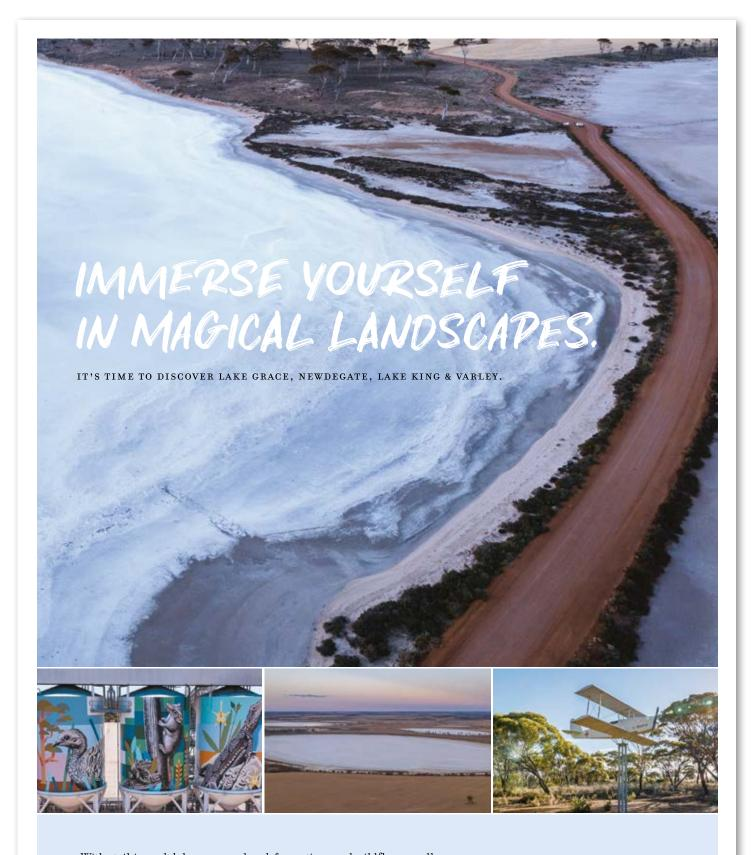
The Shire motto, "Visit the Southern Cross Skies", invites you to visit and experience our amazing night skies which have to be seen to be believed! Named after the constellation that guided the founders in 1888, today all the streets in Southern Cross are named after stars and constellations.

The gold prospecting history of the region is richly displayed at the local museum which is situated in the building that was originally the first courthouse built east of York in 1892. Agricultural displays also round out the history of the area with both farming and mining being the main industries.

Explore the rich history of the region and enjoy the modern facilities provided, including clean, modern amenities, an outdoor gym, dog exercise park and free wifi in the main town site.



www.yilgarn.wa.gov.au



With striking salt lakes, unusual rock formations and wildflower walks, our landscapes will inspire any level of photographer. There is much to explore with historical museums, cultural story trails and public art displays including the stunning Public Silo Trail native wildlife mural by Brenton See in Newdegate.

WWW.LAKEGRACEVISITORCENTRE.COM.AU





Quairading

Toapin Weir, Pink Lake, Nookaminnie Reserve, friendly locals, great coffee, cold beer and so much more.











Visit us for more info:

Quairading CRC 1 Parker Street, Ph: 9645 0096

Shire of Quairading Admin Centre 10 Jennaberring Road, Ph: 9645 2400

www.visitquairading.com.au



Jewellery

- 🀲 repairs
- **designs**
- rebuilds
- **w** valuations



Watches

- repairs
- **batteries**
- 🏽 bands & straps
- **testing**

MERREDIN & GERALDTON

70 Barrack Street Merredin WA 6415

P. 08 9041 1340

E. merredin@leonbakerjewellers.com.au

83 Marine Terrace Geraldton WA 6530 P. 08 9921 5451

E. info@leonbakerjewellers.com.au

5 Generations & 136 Years in Business

• Beacon Central WA 6472

11 Rowlands Street P: 9686 1014 E: beacon@beaconcrc.net.au

• Bencubbin WA 6477

283 Monger Street P: 9685 1007

E: bencubbin@bencubbincrc.net.au

Bruce Rock WA 6418

40-42 Johnson Street P: 9061 1687 E: roctel@wn.com.au

• Corrigin WA 6375

55 Larke Crescent P: 9063 2778

E: corrigin@crc.net.au

• Cunderdin WA 6407

57 Main Street P: 9635 1784

E: admin@cunderdincrc.net.au

• Dowerin WA 6461

13 Stewart Street P: 9631 1662

E: admin@dowerincrc.org.au

• Hyden WA 6359

40 Naughton Street P: 9880 5088

E: hyden@hydencrc.com.au

• Kellerberrin WA 6410

94 Massingham Street P: 9045 4991 E: coordinator@kecrc.org.au

• Kondinin WA 6367

3-5 Gordon Street P: 9889 1117 E: reception@kondinincrc.com.au

• Koorda WA 6475

43 Railway Street P: 9684 1081

E: manager@koordacrc.net.au

Kulin WA 6365

38 Johnston Street P: 9880 1021

E: crccounter@kulin.wa.gov.au

• Merredin WA 6415

110 Barrack Street P: 9041 1041 E: merredin@crc.net.au

• Mukinbudin WA 6479

8 White Street P: 9047 2150 E: info@mukacrc.net.au

Narembeen WA 6369

2/19 Churchill Street P: 9064 7055

E: crcmanager@narembeen.wa.gov.au

• Nungarin WA 6490

28 Railway Avenue P: 9046 5400

E: crc2@nungarin.com.au

Quairading WA 6383

1 Parker Street

P: 9645 0096

E: admin@quairadingcrc.com.au

Southern Cross WA 6426

Canopus St

P: 9049 1688

E: crc@yilgarn.wa.gov.au

Westonia WA 6423

41 Wolfram Street P: 9046 7063

E: community@westonia.wa.gov.au

Wyalkatchem WA 6485

Lot 5700 Railway Terrace P: 9681 1500

E: admin@wyalkatchemcrc.com



CRCs provide a central, easily accessible point for local people, businesses and visitors to access a comprehensive collection of essential information and services. These services can include:

- Printing, Scanning and Faxing
- Internet Access + Wi-Fi
- **Photo Printing**
- **Desktop Publishing**
- Government/Community Information
- Video Conferencing

Many CRCs deliver a range of services on behalf of external agencies including:

- Medicare
- Centrelink
- Licensing and Training Organisations
- **Banks**
- **Post Offices**
- **Visitor Information Centres**
- **Public Library**
- Local Newspaper

For details on the services available at your local CRC, find their website on www.crc.net.au.





Kulin Visitor Centre and Community Resource Centre | PH: (08) 9880 1021 E: crccounter@kulin.wa.gov.au | W: visitkulin.com.au | Open: Mon-Fri 8.30am - 4.30pm











